

### **Meeting Agenda**



- I. Recap
- II. Standards to Promote Walkable Places
- III. Guess Speaker Jeff Taebel
- IV. Next Meeting Preparation
- V. Homework
- VI. Public Comment

### I. Recap:



Other U.S. cities' practice to promote walkable places

- Approaches to decide location (Where)
  - -- City Initiated Approach
  - -- Applicant Initiated Approach
- Standards to promote walkable places (What)
  - -- Building Setbacks
  - -- Parking Requirements
  - -- Building Frontage
  - -- Pedestrian Realm





### Standards to Promote Walkable Places



- Building Setbacks
- Parking Requirements
- Building Frontage
- Pedestrian Realm
- Active Ground Floor
- Building Façade and Design
  - Transparency
  - Minimum and Maximum Building Height
  - Minimum Ground Floor Height
  - Parking Structures

## Building Façade & Design Transparency



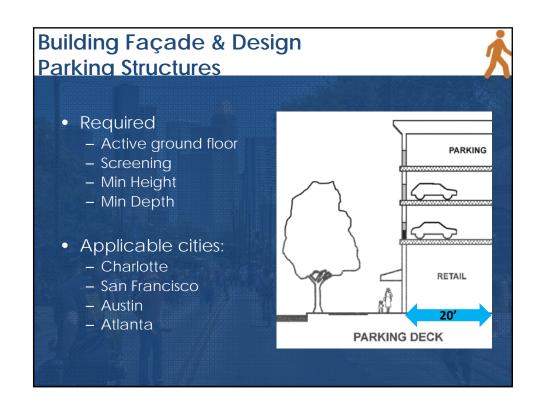
- Minimum ground floor transparency requirements
- Applicable cities:
  - Oakland
  - Atlanta
  - Denver
  - San Francisco
  - Portland
  - Austin
  - Charlotte
  - Washington D.C.





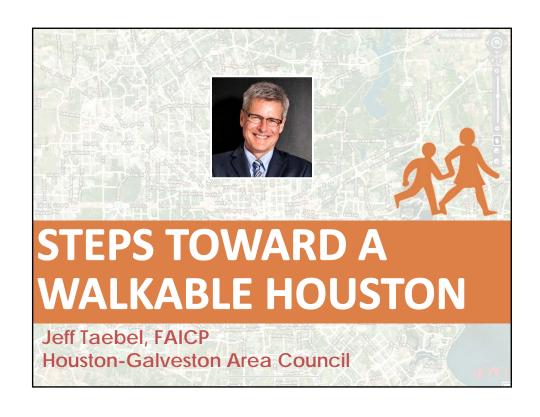







# Building Design Standards Discussion Does building design significantly impact walkable places? If so, should we consider building design criteria for creating walkable places in Houston?

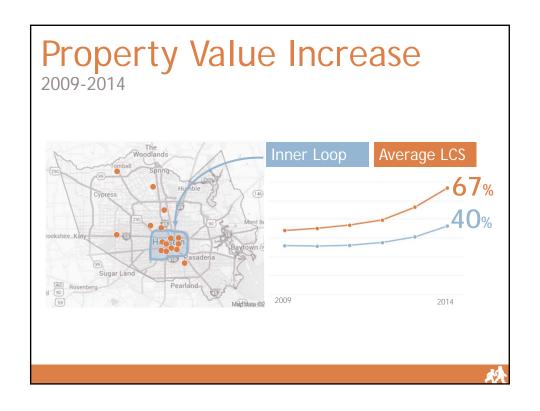








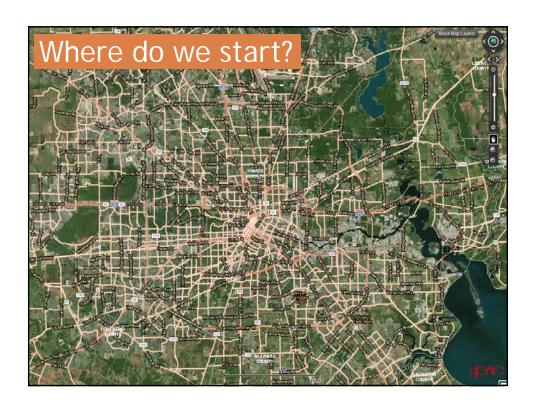







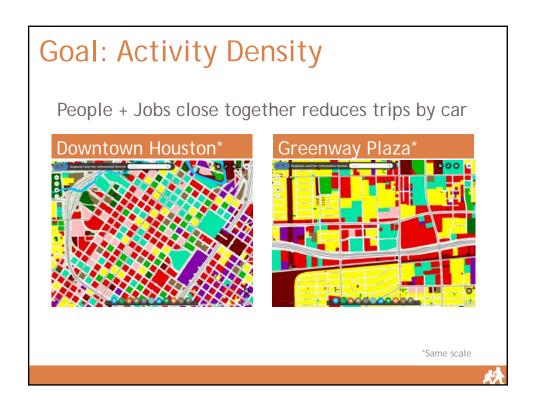


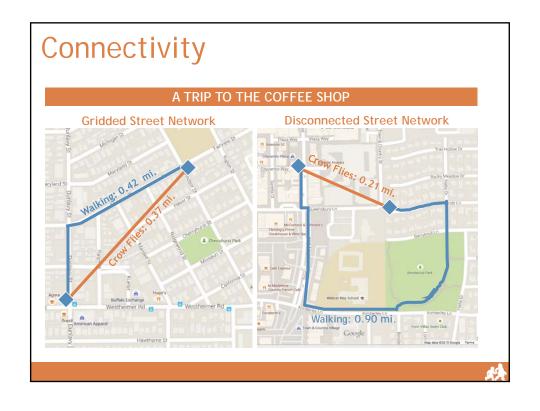


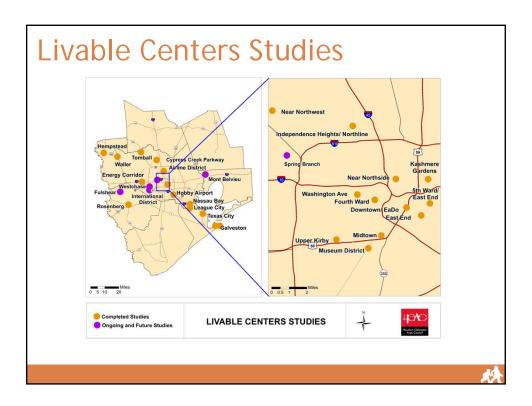













### **Livable Centers Studies**

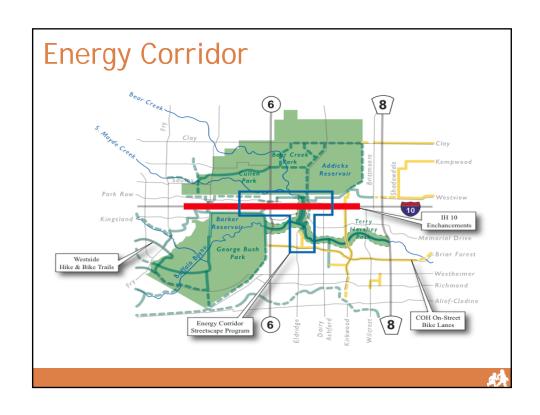
- Began in 2008
- 25 studies complete, 3 underway, 2 pending
- Selected through competitive process
- Average cost \$200,000 (80% federal, 20% local match)
- 9 month timeframe
- H-GAC is project manager












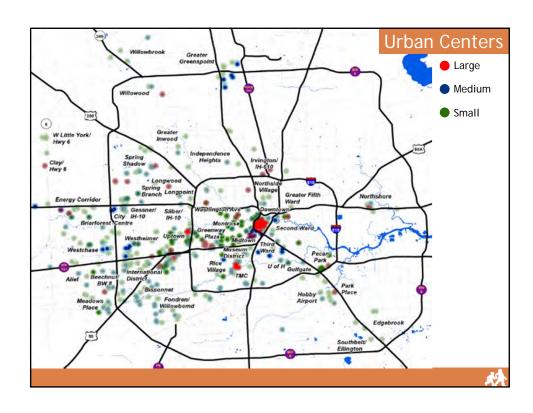






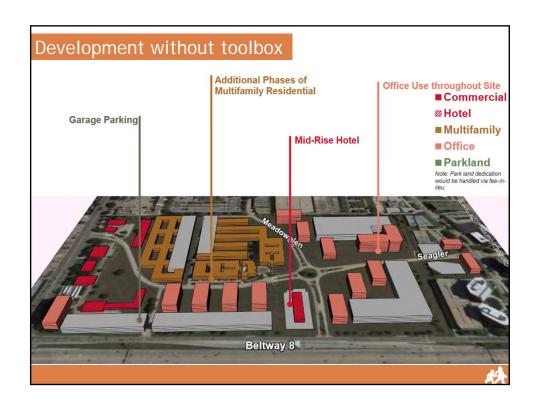


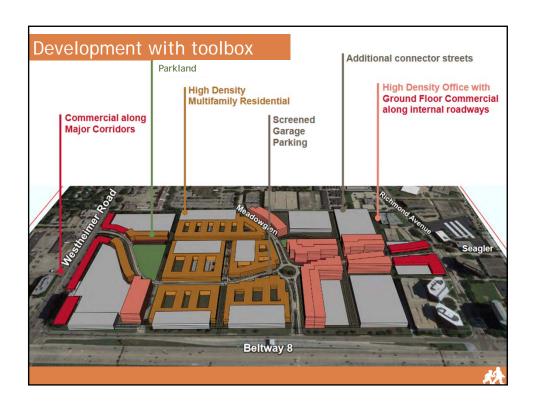


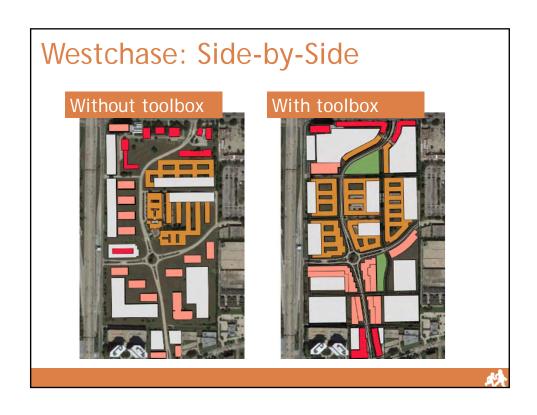




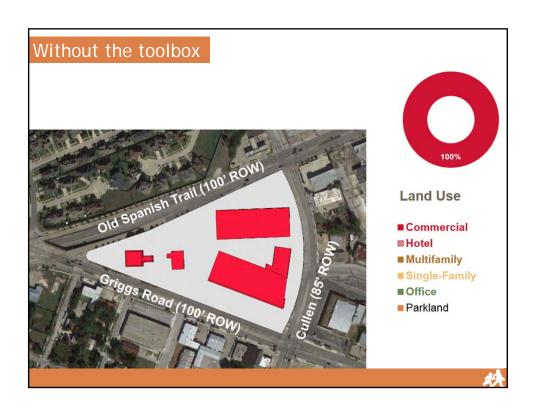




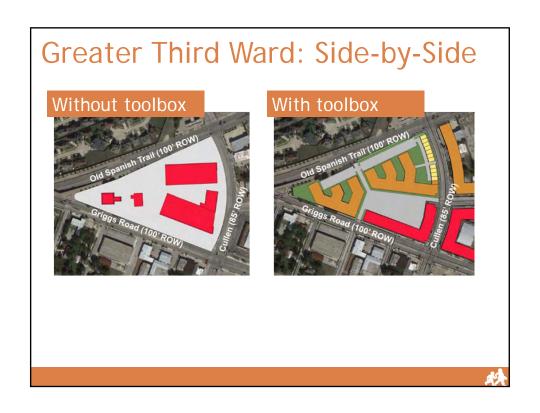


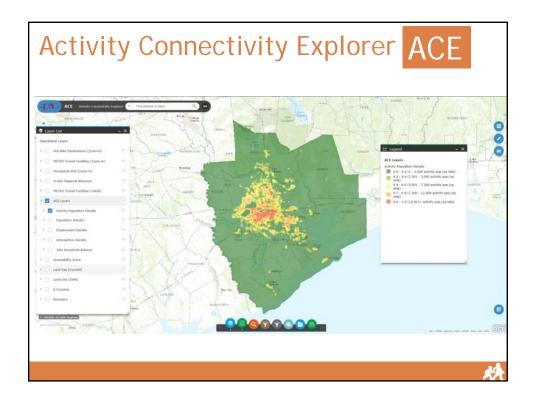










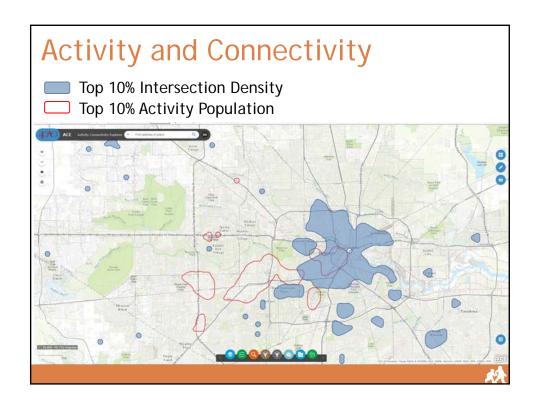


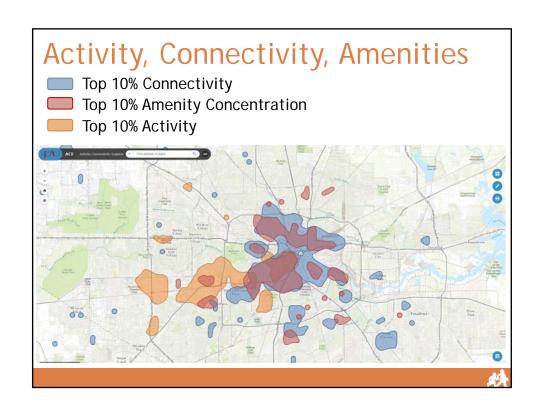
### **ACE Overview**


- Density Indicators
  - Population
  - Employment
  - Activity Population (Population + Employment)
  - Jobs/Housing balance
- Connectivity Indicators
  - Intersections
- Accessibility Indicators
  - Amenities (Ped-bike destinations)

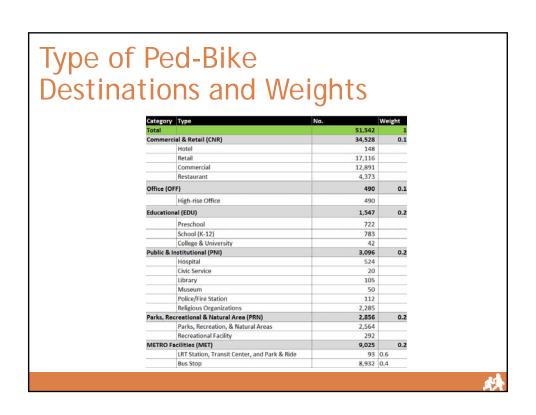
Accessibility Score =
Activity Index (40%) + Connectivity Index (20%) + Amenity Index (40%)















# THANK YOU

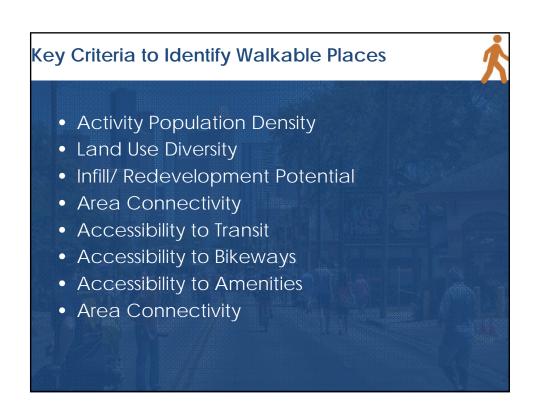
### Jeff Taebel, FAICP

Director of Community and Environmental Planning Houston-Galveston Area Council jeff.taebel@h-gac.com

### Links

- h-gac.com/livablecenters
- ourregion.org/casestudies.html
- h-gac.com/livablecenters/tools.aspx

# I. Recap II. Standards to Promote Walkable Places III. Guess Speaker – Jeff Taebel IV. Next Meeting Preparation V. Homework VI. Public Comment



### **Next Meeting Preparation**



- Four Charrette Case Studies
  - Promoting Walkable Places along <u>Corridors</u>
    - Westheimer Rd between Dunlavy St & Montrose Blvd
    - North Main St between Quitman St & Hogan St
  - Promoting Walkable Places in Geographic Areas
    - Midtown Area
    - (East Downtown Area) <u>EADO Area</u>

