Ordinance Changes

Patrick Walsh, P.E.

Director, Planning & Development Department City of Houston

Brian J. Crimmins

Chief of Staff, Planning & Development Department City of Houston

Quality of Life Committee Wednesday, April 29, 2015



History of Changes

 2013 Chapter 42 Amendments – Follow-up items - Super Neighborhood Top 10 Planning Commission Subcommittee - Chaired by Commissioner Jim Jard Neighborhood & Developer Representatives - Subject-matter experts Minor related changes outside "Chapter 42" - Chapters 10, 33, 39, 40, and 42



Timeline for Commission/Council

- April 16th Commission Hearing
- April 29th Council Quality of Life Committee
- May 1st Public Comment Period Ends
- May 14th Commission Consideration
- May/June Council Hearing & Consideration



Proposed Requirements



Residential Group Meters

Screening must:

- 1. Be a fence constructed of opaque material or vegetation;
- 2. Obstruct view from the public street; and
- 3. Provide clearance around meters per CenterPoint standards.









Group Mailboxes

Group mailboxes placed within the public right-of-way may not obstruct:

- Sidewalks, driveways, or streets;
- Street or driveway intersection 2. visibility; and
- 3. Access to utilities, fire hydrants; etc.







01

0T

9.1

9.1

9.11

0.2

9.11

41

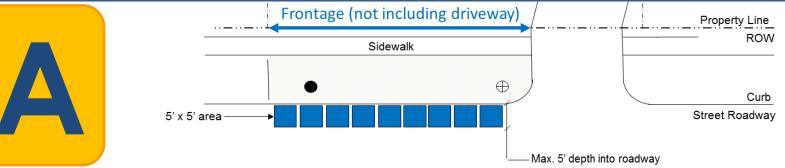
9.2

61

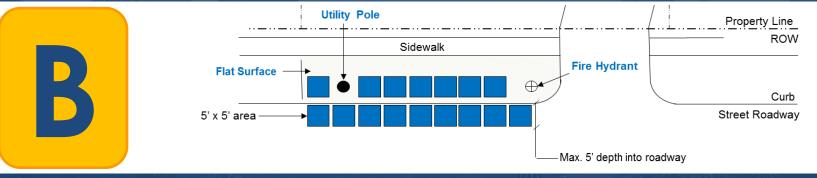
91

Garbage/Recycling Collection

Option A: 10' of linear frontage per unit



Option B: Stacked in public right-of-way (2 per unit)





Developments that opt-in to the 5' building line must install underground electrical service connections that meet Centerpoint standards.

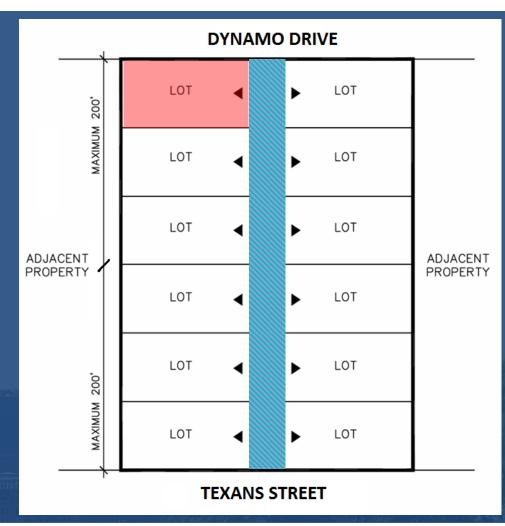






Old Rules:

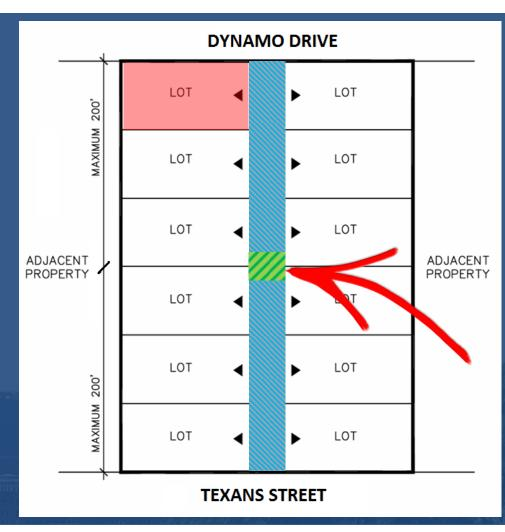
- 1. Maximum 200' from a public street
- 2. Public street did not need to be improved with roadway
- 3. Allowed to connect multiple shared driveways
- 4. 16' wide shared driveway





Current Rules:

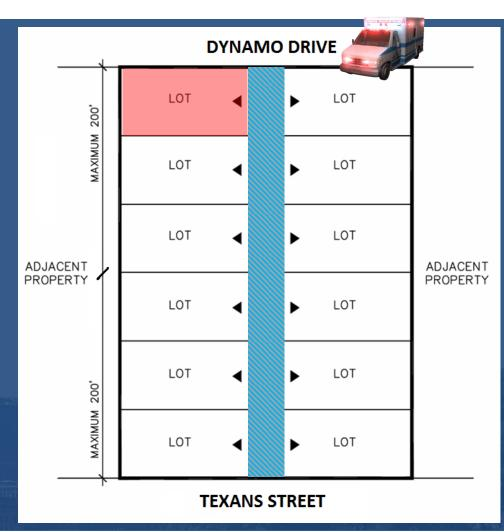
- 1. Maximum 200' from a public street
- 2. Public street must be improved with roadway
- 3. Not allowed to connect multiple shared driveways
- 4. 18' wide shared driveway





Proposed Rules:

- 1. Maximum 200' from a public street or Type I PAE
- 2. Public street or PAE must be improved with roadway
- 3. Allowed to connect multiple shared driveways
- 4. 18' wide shared driveway





Building Line Encroachments

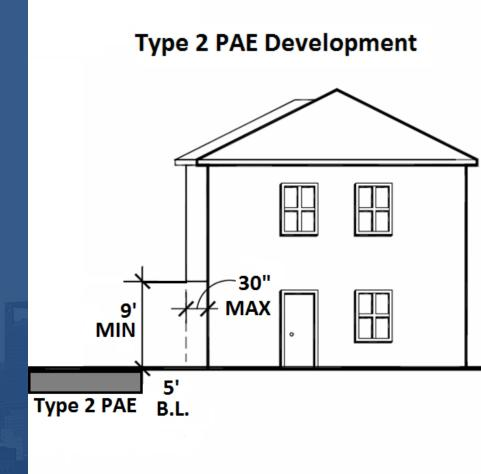




Collector and Local Streets

Building Line Encroachments

- Along Type 2 PAEs
 9' or higher and 30" max
- No variance needed:
 1. Approved Certificate of Appropriateness
 2. "Dual Building Line"





Construction/Maintenance Easement

- Create a variance process
- Require notification
 - Surrounding neighbors
 - Sign on property
 - District Councilmember
- Commission will consider request using Chapter 42 criteria:
 - Hardship or unique circumstance
 - Meets the intent of rules
 - Not solely financial hardship





Minimum Building Line/Lot Size

- Expand effective length to 40 years (Minimum Building Line)
- Protected when application is accepted
- Create a simplified renewal process
- Create and clarify process to rescind the designation



Minimum Lot Size

- Staff will advise applicant on process and criteria for consideration before submittal
- Government and utility land removed from calculation
- Government and utility land neutral



Miscellaneous Changes

Clarification of ordinance
 language & requirements

 Various technical & process amendments



Summary of Ordinance Changes

2013/14 Planning Commission Subcommittee Subcommittee Chair: Jim Jard, Houston Planning Commission Document Date: March 25, 2015

Screening of Residential Group Electric Meters

 Require the screening of group electric meters (three or more meters clustered) that would otherwise be visible from the street. [Page 1, Section 33-111]

Garage/Recycling Collection Service for Single-Family

 Change the eligibility requirements for basic garbage collection service for single-family developments that have: 1) 25 residential units or less; and 2) shared driveways or private streets. Developments will be required to have either: 1)10 feet of frontage along the public street for each residential unit; or 2) an area within the public right-of-way that allows for the placement of two automated collection containers (5'x5') per residential unit. [Page 1, Section 39-63]

Location of Group Mailboxes

 Clarify where in the public right-of-way a group mailbox can be constructed. The group mailbox cannot obstruct: 1) sidewalks or street paving; 2) visibility at streets or driveways; and 3) access to utilities, fire hydrants, etc. [Page 15, Section 40-13]

Shared Driveways

- Require single-family developments opting into a building line of five feet or less to provide underground electrical service that meets Centerpoint Energy's design requirements. [Page 2, Section 42-157]
- Allow a shared driveway to take access from a type1 permanent access easement. [Page 2, Section 42-145]
- Modify the standard shared driveway length to be a maximum of 200 feet from a type 1 permanent access easement or a public street with an improved roadway. [Page 2, Section 42-145]

Building Line Encroachments

 Allow an encroachment into a non-deed restriction building line requirement less than 10 feet along a collector or local street with the following conditions: 1) the encroachment is cantilevered; 2) the encroachment is 30 inches or less; 3) the

For more information on the proposed changes, contact Brian Crimmins with the Houston Planning & Development Department at (832) 393-6600 or <u>brian.crimmins@houstontx.gov</u>



www.houstonplanning.com

Announcements

City Considers Updates to Development Ordinances

The Planning and Development Department is proposing amendments to Chapters 10, 33, 39, 40, and 42 of the Code of Ordinances related to subdivision plat and site plan applications. The Houston Planning Commission will hold a public hearing for comments on the proposed changes on Thursday, April 16th at 2:30pm in the Public Level Chambers of the City Hall Annex (900 Bagby Street).

To view a summary of the proposed changes, click here To view the proposed ordinance language, click here



For additional information, please contact Brian Crimmins at (832) 393-6600 or brian.crimmins@houstontx.gov





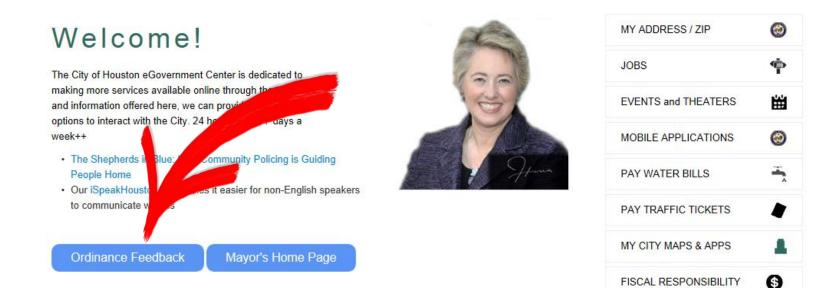
SITE MAP

CONTACT PLANNING

Planning & Development (P&D) Dept. 611 Walker Street, 6th Floor Houston, TX 77002 Phone: 832.393.6600 planningdepartment@houstontx.gov

www.houstontx.gov







Comment period open through: May 1, 2015

Brian J. Crimmins P.O. Box 1562 Houston, Texas 77251

brian.crimmins@houstontx.gov (832) 393-6600



Timeline Going Forward

- May 1st Public Comment Period Ends
- May 14th Commission Consideration
- May/June Council Hearing & Consideration

